Marine Spatial Planning in NOAA

Environmental Law Institute
July 28, 2009

Margaret Davidson

Director, NOAA Coastal Services Center



Balancing Competing Uses






MSP Functions and Capabilities

- Spatially explicit ecosystem information
- Spatially explicit ocean use assessments
- Decision support tools
- Interagency coordination and capacity building
- Policy framework and leadership



Applying Geospatial Data and Analyses



Marine Cadastre

Georegulations

Marine Infrastructure

Geology and Seafloor *

Marine Habitat and Biodiversity *

Human Uses *

Base Maps



^{*} Denotes significant gaps in data

Implementing MSP within NOAA

Marine Protected Area (MPA) Center

- Developing framework for a national system of MPAs
- Releasing analysis reports on "de facto" MPAs
- Ocean Uses Atlas

National Marine Fisheries Service

- Essential Fish Habitat Mapper
- Fisheries GIS Portal

NOAA Coastal Services Center

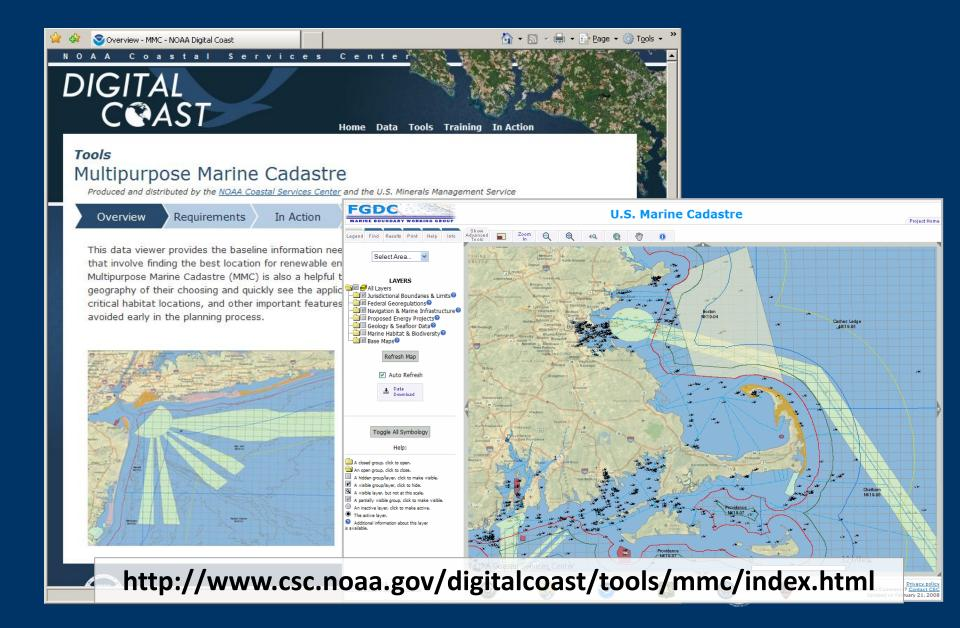
- Multipurpose Marine Cadastre
- Legislative Atlas
- Boundary making best practices

National Marine Sanctuary Program


- Rezoning the Florida Keys National Marine Sanctuary
- Balancing conservation objectives with public access



Multipurpose Marine Cadastre



Essential Fish Habitat Mapper



Questions?

